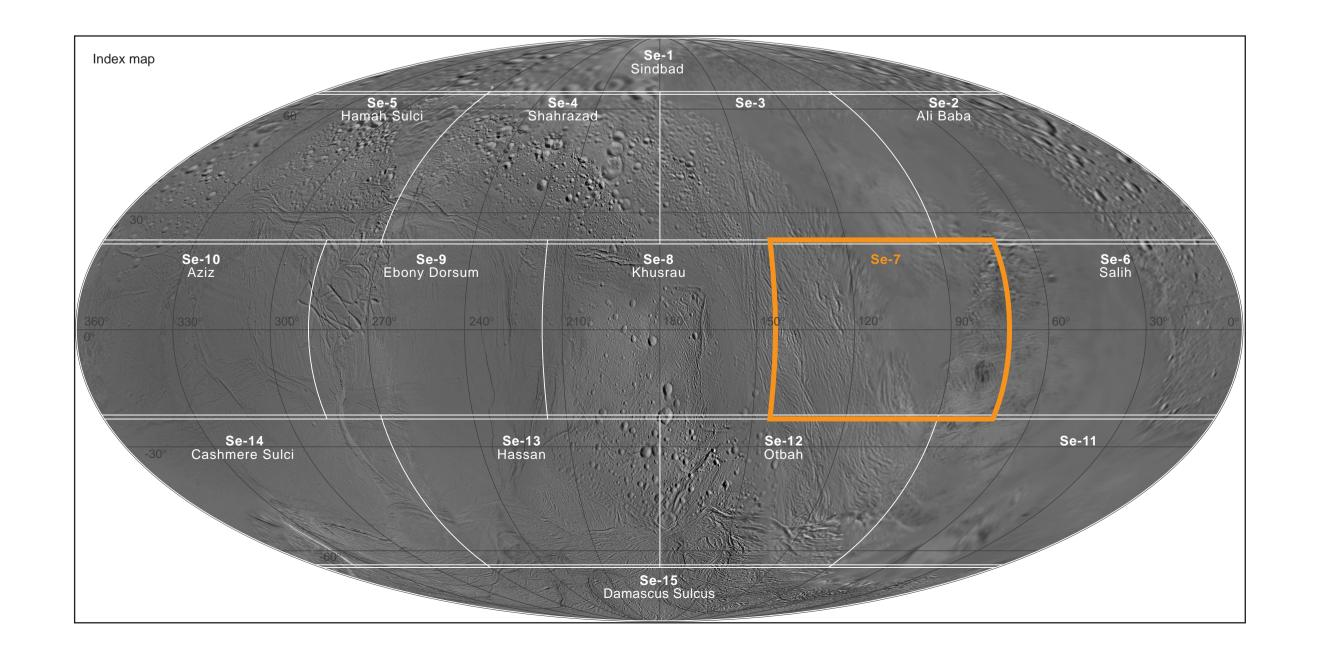
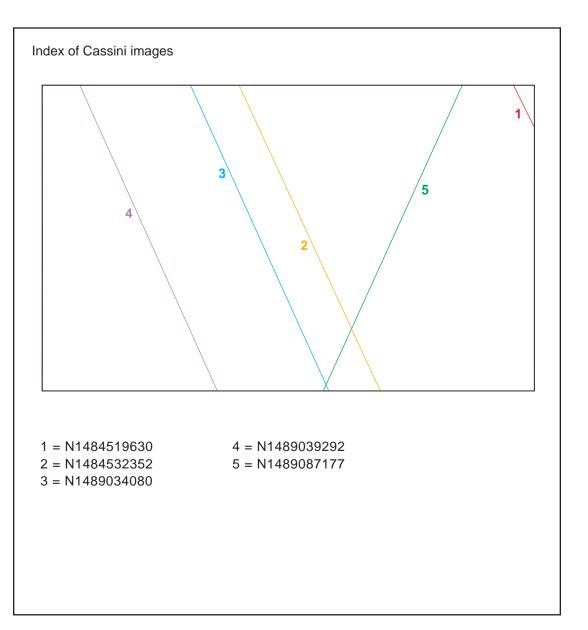
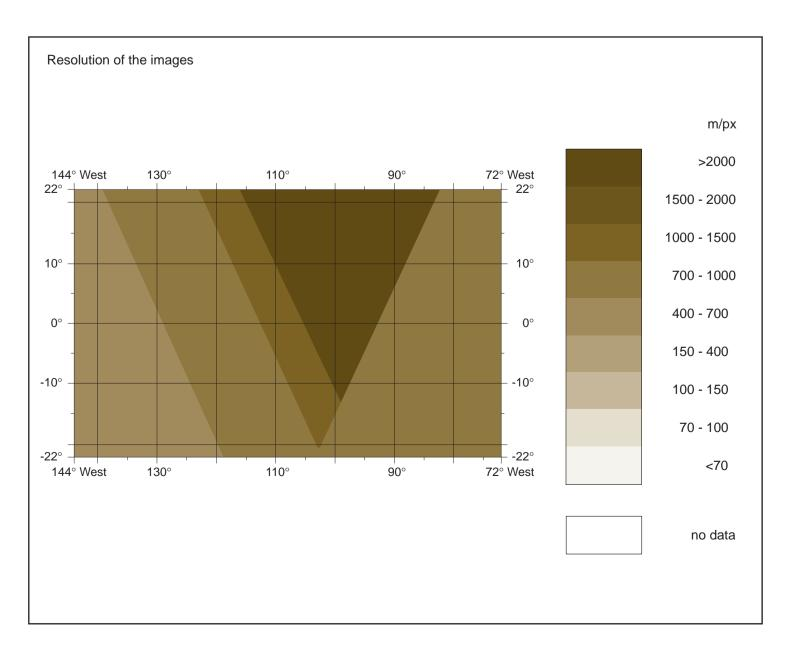


Scale 1 : 500 000







GENERAL NOTES

This map sheet is the 7th of a 15-quadrangle series covering the entire surface of Enceladus at a nominal scale of 1: 500 000. The source of map data was the Cassini imaging experiment (Porco et al., 2004)^{1,2}.

Cassini-Huygens is a joint NASA/ESA/ASI mission to explore the Saturnian system. The Cassini spacecraft is the first spacecraft studying the Saturnian system of rings and moons from orbit; it entered Saturnian orbit on July 1st, 2004. The Cassini orbiter has 12 instruments. One of them is the Cassini Imaging Science Subsystem (ISS), consisting of two framing cameras. The narrow angle camera is a reflecting telescope with a focal length of 2000 mm and a field of view of 0.35 degrees. The wide angle camera is a refractor with a focal length of 200 mm and a field of view of 3.5 degrees. Each camera is equipped with a large number of spectral filters which, taken together, span the electromagnetic spectrum from 0.2 to 1.1 micrometers. At the heart of each camera is a charged coupled device (CCD) detector consisting of a 1024 square array of pixels, each 12 microns on a side.

MAP SHEET DESIGNATION

Se Enceladus (Saturnian satellite)

500K Scale 1 : 500 000

0/108 Center point in degrees consisting of latitude/west longitude

CMN Controlled Mosaic with Nomenclature 2006 Year of publication

- Radiometric correction

IMAGE PROCESSING³

Geometric correctionPhotogrammetric adjustment using least-square and limb-fitting techniques

- Map projection

Photometric correction using the Hapke bidirectional reflectance function
Processing of the mosaic

CONTROL

For the Cassini mission, spacecraft position and camera pointing data are available in the form of SPICE kernels. SPICE is a data system providing ancillary data such as spacecraft and target positions, target body size/shape/orientation, spacecraft orientation, instrument pointing used for planning space science missions and recovering the full value of science instrument data returned from missions (http://naif.jpl.nasa.gov/). While the orbit information was sufficiently accurate to be used directly for mapping purposes, the pointing information was improved using limb-fit techniques. Newly derived tri-axial ellipsoid models were used to calculate the surface intersection points. A spherical reference surface is used for map projections.

A 3-D control net was set up to correct errors in the nominal camera pointing data. The adjustment improved the computed camera pointing angles and the 3-D control net with average one sigma errors of 736 m, 335 m, 608 m for the x, y, z coordinates, respectively. Unfortunately, the control points are not equally distributed over Enceladus' surface due to missing stereo data around the prime meridian. The improved pointing data were used to calculate a medium-resolution, controlled mosaic. Finally, the high-resolution mosaic calculated as described above was registered on the controlled mosaic to improve its global accuracy and feature definition.

MAP PROJECTION

Mercator projection onto a secant cylinder using standard parallels at 13°S and 13°N Scale is true at 13°S / 13°N

Adopted figure: sphere Mean radius: 252.1 km⁴

Grid system: planetographic latitude, west longitude

NOMENCLATURE

Names are approved by the International Astronomical Union (IAU). For a complete list of IAU-approved names on Enceladus, see the Gazetter of Planetary Nomenclature at http://planetarynames.wr.usgs.gov/.

REFERENCES

¹ Porco, C.C., West, R.A., Squyres, S., McEwen, A., Thomas, P.C., Murray, C.D., DelGenio, J.A., Ingersoll, A.P., Johnson, T.V., Neukum, G., Veverka, J., Dones, L., Brahic, A., Burns, J.A., Haemmerle, V., Knowles, B., Dawson, D., Roatsch, Th., Beurle, K., Owen, W., 2004, Cassini Imaging Science: Instrument Characteristics and Anticipated Scientific Investigations at Saturn, Space Science Review 115, 363-

² Porco, C.C., Helfenstein, P., Thomas, P.C., Ingersoll, A.P., Wisdom, J., West, R.A., Neukum, G., Denk, T., Wagner, R., Roatsch, Th., Kieffer, S., Turtle, E.P., McEwen, A., Johnson, T.V., Rathbun, J., Veverka, J., Wilson, D., Perry, J., Spitale, J., Brahic, A., Burns, J.A., DelGenio, A.D., Dones, L., Murray, C.D., Squyres, S., 2006, Cassini Observes the Active South Pole of Enceladus, Science, 311, 1393-1401.

³ Roatsch, Th., Wählisch, M., Giese, B., Hoffmeister, A., Matz, K.-D., Scholten, F., Wagner, R., Neukum, G., Helfenstein, P., Porco, C.C., 2006, High Resolution Enceladus Atlas derived from Cassini-ISS Images, submitted to Planetary and Space Sciences.

⁴ Thomas, P.C., Burns, J.A., Helfenstein, P., Squyres, S., Veverka, J., Porco, C.C., Turtle, E.P., McEwen, A., Denk, T., Giese, B., Roatsch, Th., Johnson, T.V., 2006, Shapes of the Saturnian Icy Satellites and their Significance, submitted to Icarus.

We greatly appreciate helpful discussions with Blue, J. and Kirk, R. (USGS).

Image processing: Hoffmeister, A., Roatsch, Th., Scholten, F., Matz, K.-D.

Cartographic production and design: Kuhn, A., Nieselt, K., Vorbeck, N., Wählisch, M.

EDITO

German Aerospace Center (DLR), Institute of Planetary Research, Roatsch, Th.

Please send comments, suggestions, and questions to Thomas.Roatsch@dlr.de.

